

Lauku Ceļotājs

www.celotajs.lv

How to plan and monitor long distance walking trails

By the president of the association Ms. Asnate Ziemele

About Latvian Rural Tourism association

- Established in 1993;
- Today: ca 350 members rural tourism entrepreneurs;
- Main aims:
 - » To develop & promote rural areas & sustainable tourism there;
 - » To represent & protect interests of its members on a national & international level;
 - » To control the quality of the environment and tourism services;
 - » To take a part in the development of legislation documents connected to tourism, development of rural areas and nature protection



celotajs.lv

Hiking – sustainable way of traveling

Minimal Carbon Footprint

- Traveling to less known areas
 off seazon preventing
 overtourism
- Beneficial to the local communities
- Protecting and enhancing
 opportunities for the future
- Valuing the environment and looking after natural resources



Motivating hikers to be sustainable

- Use re-usable water
 bottles / buy products
 with less packaging
- Carry your trash with you
- Leash your dogs
- Keep quiet and do not disturb the wild animals
- Pay attention to environment protection notices, stick to the path
- Use local services and accommodations



Forest trail Project

- Project "Long distance cross-border hiking trail "The Forest trail"" is partfinanced by the European Union and European Regional Development Fund Central Baltic Programme.
- **Duration**: 01.04.2019.-30.06.2021.
- 9 project partners from LV and EE
- Goal to develop a sustainable cross-border tourist attraction, promoting great biodiveristy, beautiful forest landscapes, national parks and protected areas, meadows that represent ancient landscapes, birdwatching, mushrooming and hiking.
- Financial support of EU programme Central Baltic programme: € 960 418
 Partners contribution: € 255 301







Forest Trail ~1050km from Riga – Tallinn https://baltictrails.eu/forest/



FOREST TRAIL long-distance forest hiking trail in Latvia and Estonia

The Forest Trait is a long-distance hiking route from Riga, Latvia, to Tatlinn, Estonia, passing through the most afforested territories in both countries. The route is split up into approximately 50 one-day routes, each of them around 20 kilometres long. Some of the routes are

more difficult than others, so please choose the ones that are most appropriate for you. The Forest Trail is planned as part of the E11 European long-distance hiking path.



LATVIA / ESTONIA



Forest trail – Northern part of E11 long-distance hiking path

- Currently the trail is 2,070 km long
- E11 crosses The Netherlands, Germany and Poland
- Membership in ERA European Ramblers Association

https://www.era-ewv-ferp.org





Project approach

- 3 crucially important stakeholder groups: local people, local tourist service providers, local municipalities
- Identification of the best route itinerary relying on local knowledge
- **Inspection trips**, open for public
- Trail marking, implementation of small scale infrastructure elements

celotajs.lv

Marketing and IT solutions

Trade fares and **travel fares**


Trail inspection hikes
















meztal	ka	Following		***
B posts	82	fallowers	8 follow	ving.

Mežtaka

Mežtaka tiek veidota ar Eiropas Savienibas un Eiropas Regionala attistibas fonda Centralas Baltijas programmas atbalvtu.

Publicant by learnable, guritab, shuch 29 + 4 more

Active social media profiles – important for the personal communication.



Instagram www.instagram.com/meztaka

Social media – Facebook www.facebook.com/meztaka www.facebook.com/metsamatkarada



celotajs.lv

Previous experience with Baltic Coastal Hiking trail coastalhiking.eu



o Latvia -Estonia

o 1200 km

Sandy & stony beaches, cliffs & outcrops;

• **700 sights**

- Historic coastal towns, fishermen villages & 2 capitals- Riga , Tallinn
- Complete tranquillity & remoteness
 <-> areas with cafes, pubs & souvenir shops





BALTIC

HIKING

COASTAL

EUROPEAN UNION

Route marking











Involving service providers, locals: handbook, network seminars, study tours, workshops

- Who is the long-distance hiking target audience?
- What are the hikers needs?
- How to create a new product for the hikers?
- How to organise group tours?



celotajs.lv

Examples of the printed materials: >>> Baltic Coastal Hiking tourist brochure

- The brochure introduces the Baltic Coastal Hiking route along the Baltic Sea coast between Riga and Tallinn.
- Available in 5 languages (LV, EE, RU, DE, ENG)



ITINERARY OF THE BALTIC COASTAL HIKING ROUTE 1200 km, part of the European long distance hiking route E9 8 sections, any part of the itinerary can be chosen for a hike 40 days, a taily hike of around 20 km


LAORTAKA IN LVI IN LATVIA: Nida - Liepāja - Ventuplis -Cope Kolka - Jūrmala - Rīga - Saulkrasti - Ainašr

0		270 km	ang 1-15
0		115.6m	day 16-20
0		Bà àm:	day 21-26
16	THE VIDZEME CIDART	712 410	Sec 25-10

(RANNIKU MATKARADA IN EST) IN ESTONIA: Ikia - Parnu - Virtsu - Lihula - Haepsalu - Paldiski - Tallinn

CO MANU TOWN AND FIGHING FILLAGES.	228.80	day 21-41
MATSALU NATIONAL PARK AND THE WEST ESTONIAN ISLANDE	THE APP	day 12-48
O HAAPSALO AND VILLABES	134 km	day 67-82
CLIFFE AND WATERFALLS OF NORTHWESTERN ESTONIA THE LITTORAL OF THE GULF OF FINLAND	NUMBER OF	ing to ste

Information, guide, maps: WWW,COASTALHIKING,EU

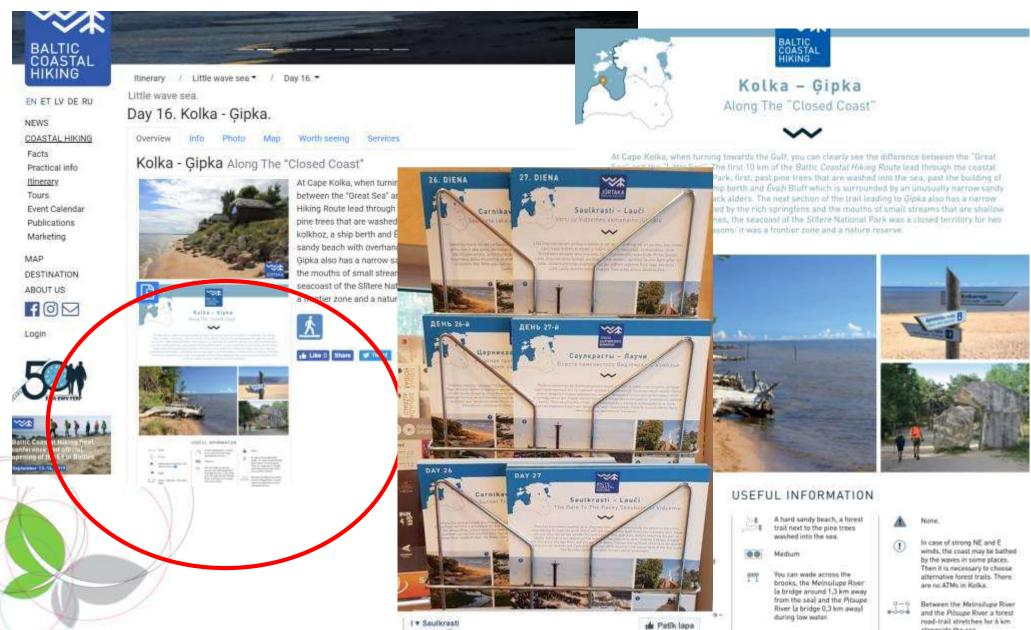


Examples of the printed materials: >>> Baltic Coastal Hiking Guide

- 60 one-day routes described in detail, including accommodations, services and practical information.
- Available in 5 languages (LV, EE, RU, DE, ENG)



...each day is downloadable/printable in web



Examples of the printed materials: >>> Baltic Coastal Hiking Tour Manual

- 15 hiking tours for one and multiple days (up to 16 days) in Latvia and Estonia, available in **2 languages** (DE, ENG)
- Includes the **most interesting and scenic coastal areas** of Latvia and 0 Estonia
- Manual provides schematic **tour map**, information about **the mileage**, level Ο of **difficulty**, outstanding **sightseeing objects**, **practical information** about the road surface and **starting / returning points**.

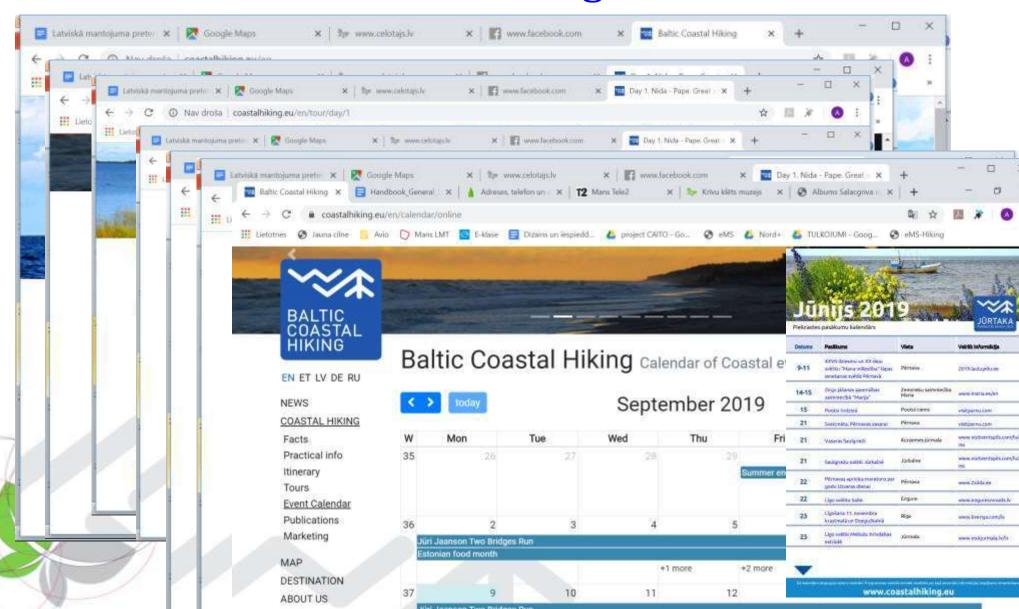






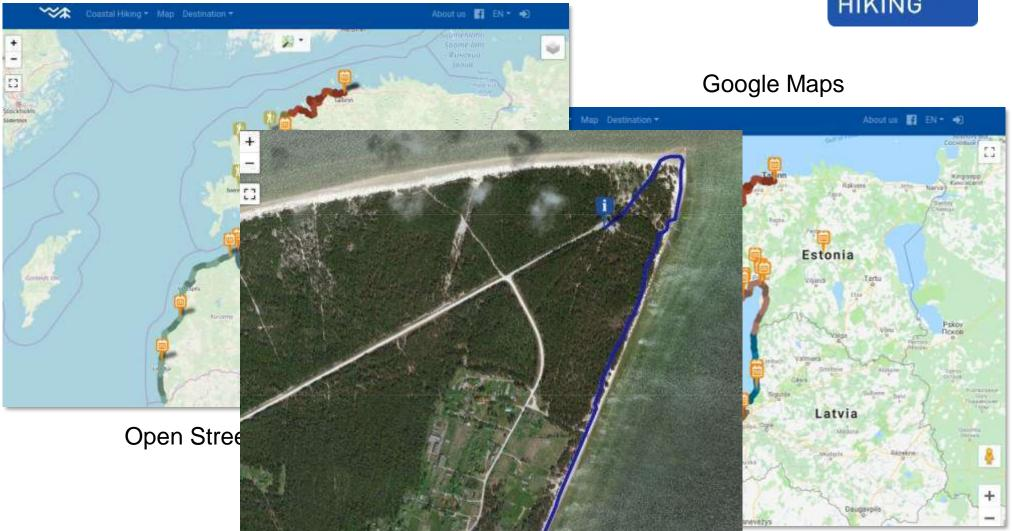


Baltic Coastal Hiking trail digital coastalhiking.eu



Open Street Map & Gogle maps use for coastalhiking.eu





Leafer | Tiles @ Esrl -- Source: Esrl, Houbed, USDA, USGS, AEX, GeoEye, Getmapping, Aeroand, IGN, IGP, UPR-EG

Trade fairs



E9 on Wikipedia

E9 European long distance path

From Wikipedia, the free encyclopedia

The E9 European long distance path, E9 path or European Coastal Path (French: Sentier Européen du Littoral) is one of the European long-distance paths, running for 5,000 kilometres (3,100 mi) from Cabo de São Vicente in Portugal to Narva-Jõesuu in Estonia.

Contents [hide]		
1	Portugal	
2	Spain	
3	France	
4	England	
5	Belgium	
6	Netherlands	
7	Germany	
8	Poland	
9	Latvia	
10) Estonia	
11	References	
12	2 External links	



Direct connection with the Coastalhiking.eu website

Hiking Waymarked Trails (Open Street Map data)

Waymarked Trails

hiking

i riding

skating



How is the Baltic Coastal Hiking trail:











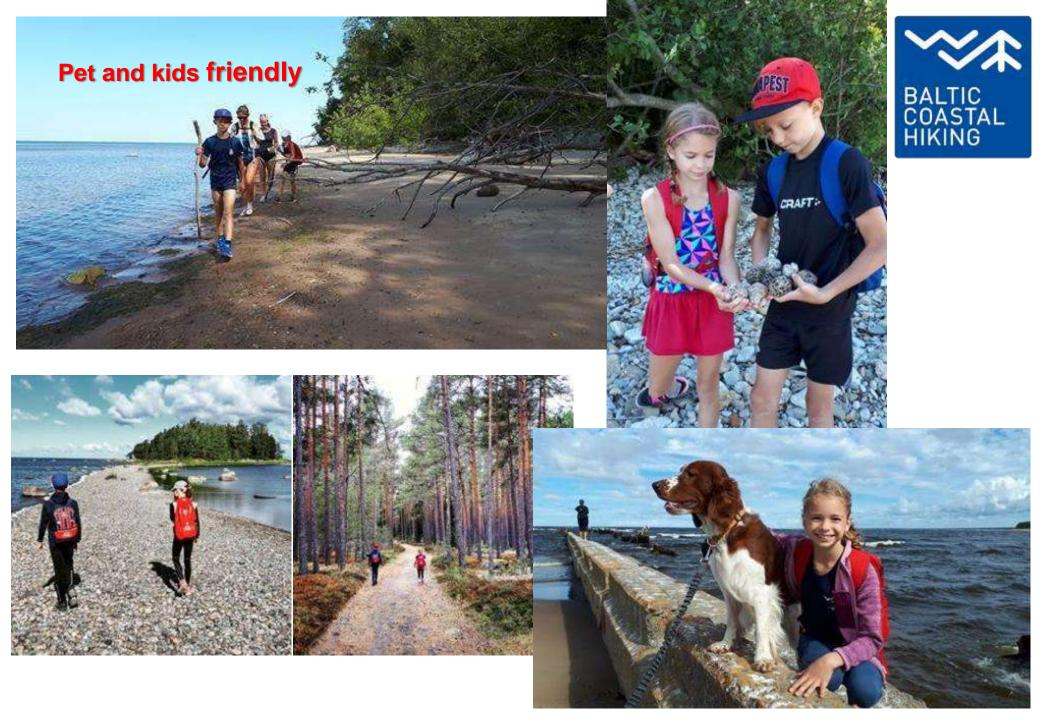






Emotional







Asnāte Ziemele Ph. +371 29285756 asnate@celotajs.lv

Latvian rural tourism association "Lauku ceļotājs" Kalnciema iela 40, Rīga, LV-1046, +371 67617600 Email: lauku@celotajs.lv Facebook: Lauku Celotajs Twitter.com/Laukucelotajs